

#### India Meteorological Department (Ministry of Earth Sciences)

#### BULLETIN NO. 4 (BOB/06/2022)

TIME OF ISSUE:0115 HOURS IST DATED: 15.08.2022 FROM: INDIA METEOROLOGICAL DEPARTMENT (FAX NO. 24643965/24699216/24623220) TO: CONTROL ROOM, NDM, MINISTRY OF HOME AFFAIRS (FAX.NO. 23093750) CONTROL ROOM NDMA (FAX.NO. 26701729) CABINET SECRETARIAT (FAX.NO.23012284, 23018638) PS TO HON'BLE MINISTER FOR S & T AND EARTH SCIENCES (FAX NO.23316745) SECRETARY, MOES (FAX NO. 24629777) H.Q. (INTEGRATED DEFENCE STAFF AND CDS) (FAX NO. 23005137/23005147) **DIRECTOR GENERAL, DOORDARSHAN (23385843)** DIRECTOR GENERAL, AIR (23421105, 23421219) PIB MOES (FAX NO. 23389042) UNI (FAX NO. 23355841) D.G. NATIONAL DISASTER RESPONSE FORCE (NDRF) (FAX NO. 26105912, 2436 3260) DIRECTOR, PUNCTUALITY, INDIAN RAILWAYS (FAX NO. 23388503) CHIEF SECRETARY, ODISHA (FAX NO. 0674-2536660) CHIEF SECRETARY, WEST BENGAL (FAX NO. 033-22144328) CHIEF SECRETARY, TAMILNADU (FAX NO. 044-25672304) ADMINISTRATOR, ANDAMAN & NICOBAR ISLANDS (FAX NO. 03192-232656) CHIEF SECRETARY, PUDUCHERRY (FAX NO 0413-2334145) CHIEF SECRETARY, ANDHRA PRADESH (FAX NO. 0863-2441029, 08645-246600) CHIEF SECRETARY, GOVT. OF CHATTISGARH (FAX NO. 771-2221206) CHIEF SECRETARY, GOVT. OF JHARKHAND (FAX NO. 651-2400255) CHIEF SECRETARY, GOVT. OF MADHYA PRADESH (FAX NO. 755-2441076)

# Sub: Depression over North Interior Odisha and adjoining North Chhattisgarh and South Jharkhand

The depression over South Jharkhand & adjoining North Odisha moved west-northwestwards with a speed of 34 kmph during last 6 hours and lay centered at 2330 hours IST of 14<sup>th</sup> August over North Interior Odisha and adjoining North Chhattisgarh and South Jharkhand near latitude 22.2<sup>0</sup>N and longitude 84.0<sup>0</sup>E about 30 km nearly north-northwest of Jharsiguda (Odisha) and 220 km east-southeast of Pendra Road (Chhattisgarh).

It is very likely to continue to move west-northwestwards and maintain the intensity of depression during next 12 hours.

# Warnings:

# (i) Rainfall:

**Odisha:** Rainfall at many places with heavy rainfall at isolated places very likely over western Odisha on 15<sup>th</sup> August.

**Gangetic West Bengal:** Light to moderate rainfall at many places likely on 15<sup>th</sup> August.

**Jharkhand:** Rainfall at many places with heavy rainfall at isolated places very likely on 15<sup>th</sup> August. **Chattisgarh:** Rainfall at most places with heavy to very heavy rainfall at isolated places very likely on 15<sup>th</sup> August.

**East Madhya Pradesh:** Rainfall at most places with heavy to very heavy rainfall at isolated places very likely on 15<sup>th</sup> August.

**West Madhya Pradesh:** Rainfall at most places with heavy to very heavy rainfall with isolated extremely heavy falls on 15<sup>th</sup> and heavy to very heavy rainfall at isolated places on 16<sup>th</sup> August.

# (ii) Wind:

Squally wind speed reaching 40-50 kmph gusting to 60 kmph is very likely over north and adjoining central Bay of Bengal and along & off Bangladesh, West Bengal, Odisha and adjoining North Andhra Pradesh coasts during next 12 hours and gradually decrease thereafter

#### (iii) Sea condition

Sea condition is likely to be rough to very rough over north and adjoining central Bay of Bengal and along & off Bangladesh, West Bengal, Odisha and adjoining North Andhra Pradesh coasts during next 12 hours and gradually improve thereafter.

#### (iii) Fishermen Warning

Fishermen are advised not to venture into north and adjoining central Bay of Bengal and along & off Bangladesh, West Bengal, Odisha and adjoining North Andhra Pradesh coasts on 15<sup>th</sup> August.

System is under continuous surveillance and the next message will be issued at 0830 hours IST of 15<sup>th</sup> August, 2022.

(Akhil Srivastava) Scientist C, Cyclone Warning Division, New Delhi

Copy to: ACWC Mumbai/ ACWC Kolkata/ ACWC Chennai/ CWC Bhubaneswar/CWCVisakhapatnam/CWC Ahmedabad/ MO Port Blair/MC Raipur/MC Bhopal/MC Hyderabad/RMC Nagpur/MC Goa/MC Bengaluru/CWC Thiruvananthapuram

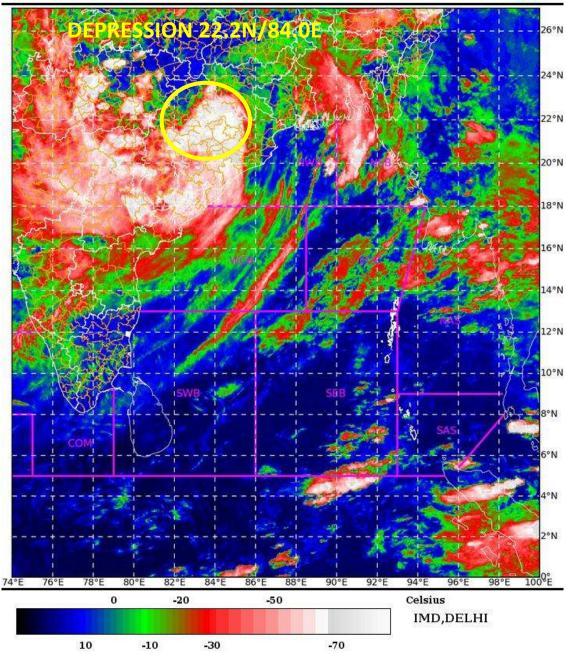
*LEGEND*: Heavy Rainfall: 64.5 to 115.5mm, Very Heavy Rainfall: 115.6 to 204.4mm Most Places: more than 76% of total stations, Isolated Places: Less than 25% of total

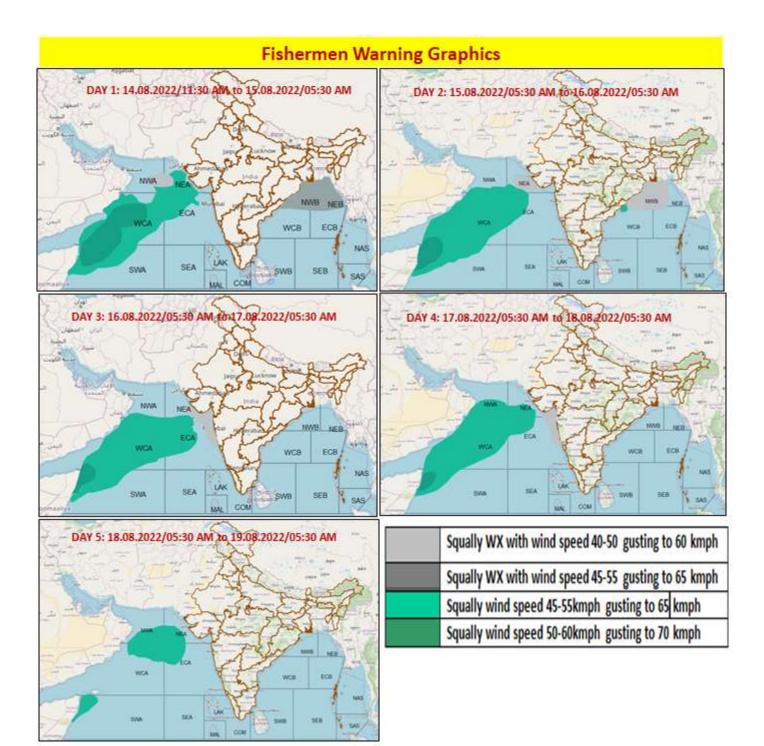


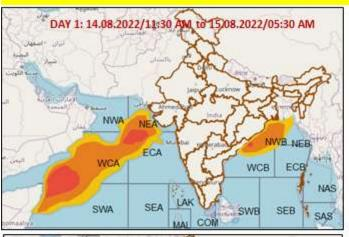
ESCS: EXTREMELY SEVERE CYCLONIC STORM (90-119 KT) SuCS: SUPER CYCLONIC STORM (2 120 KT) CONE OF UNCERTAINTY

SAT : INSAT-3DR IMG IMG\_TIR1\_TEMP 10.8 um L1C Mercator 14-08-2022/(1745 to 1812) GMT 14-08-2022/(2315 to 2342) IST









DAY 3: 16.08.2022/05:30 AM to 17:08/2022/05:30 AM

NWA

WCA

NEA

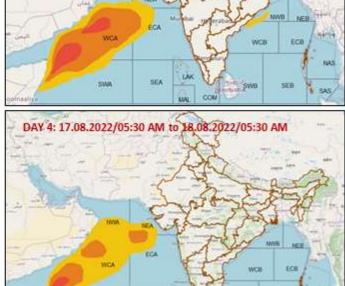
NWB NEB

WCB

EC8

NAS

# Probability of exceedance of maximum sustained winds ≥ 45 kmph



DAY 2: 15.08.2022/05:30 AM to 16.08.2022/05:30 AM



Probabilty of exceedence
Low (1-33%)
Moderate (34-67%)
High (68-100%)

CON

581

TIM

BEA

NS/A

